Leica Geosystems Catalogue 2006/2007 The right tool for every construction site





- when it has to be right

Improve your Performance with...

Leica GPS900 Big ambitions on a budget

The Leica GPS900 uses Leica Geosystems' proven GPS technology. Consisting of a Leica RX900 Controller and a Leica ATX900 GPS Antenna - the all-on-the-pole GPS900 RTK rover is ideal for oneperson stakeout and topographic tasks.

With its flexible, easy-to-use onboard software, Leica GPS900 is the ideal solution for a wide range of jobs including foundation and drainage work, alignment stakeout, topographic and asbuilt surveys. The GPS900 rover is lightweight and optimised to reduce operator fatigue. Import and export functionality allows the instrument to be compatible with Leica TPS400 and Leica TPS800.

Increase your productivity with the new Economic One-Man RTK GPS System!

Find more information on page 37!





Leica Sprinter Series Push the button and it works

Measurements have never been so easy to perform as with the Leica Sprinter Electronic Level. The Leica Sprinter allows users to perform their job quickly and efficiently.

You aim and focus, measure with one key press and the data is displayed almost instantly. There will be no more misreading and interpretation errors in reading the staff.

It is also possible to use it as an optical level. But compared to a conventional level, the digital levels' effortless, fast measurements could save your valuable time and reduce errors. No more wasting of time and materials for you and your crew. And all this for an incredible price.

Read more on page 12!

Disectory

Level Overview	0	4
Optical Levels	0	6
Digital Levels	1	2
Laser Overview	1	4
Rotating Lasers	1	6
Pipe Laser	1	9
Underground Service Locator	2	2
Laser Distancemeter	2	4
Machine Automation	2	6
Total Stations	3	0
GPS Systems	3	7

04 Level Overview

Leica Geosystems Levels

Extreme robustness, high measurement precision and an extremely competitive price. All this is making the difference! And more, Leica Geosystems levels are so easy to use. No need to spend time in training.

Our ergonomic optics are probably the finest optics in the world. Banish tired eyes forever and ensure you're really aiming accurately at the target, even in extreme light conditions.

Leica Geosystems levels can be configured to suit your work and preferences. Some levels can be read in either degrees or gons.

Just in case – some of our Leica Geosystems levels are shock resistant. So the systems can be used again straight away, even after a fall. According to ISO9022-33-05 standard. Being approved up to IP57 (total immersion) of the IEC 60529 standard, water, dust and dirt have no effect on Leica NA700 levels.



APPLICATIONS	Runner 20	Runner 24	NA720	NA724	NA728	NA730	NA2/NAK2
Daily levelling tasks: Site foremen, carpenters, construction companies, landscaping	x	х	х	х	х	X	-
Daily levelling tasks: with high demand for product robustness e.g. for construction of roads, railways and buildings	-	-	х	Х	Х	Х	-
High accuracy levelling : even for building or engineering surveyors	-	-	-	-	Х	Х	х
Precision levelling: even for settlement determinations on building, deformation measurement and monitoring bridges		-	-		-	-	x
FEATURES		-	_				
Water resistant	х	х	Х	x	Х	х	х
Waterproof (immersion) & dustproof	-	-	х	x	х	Х	-
Shock resistant	-	-	х	х	х	х	-
Rough/fine focus	-	-	-	-	х	х	-
Parallel-Plate micrometer for precise levelling (optional)	-		-	-	-	-	Х





Levelling can be so easy with digital levels from Leica Geosystems. Push the button and heights, height differences and distances are automatically displayed. There will be no more misreading and interpretation errors in reading the staff.

It is also possible to use it as a optical level. But compared to a conventional level, the digital levels effortless, fast measurements could save your valuable time and reduce errors. Our digital levels even include additional error reducing functions such as built-in tilt sensors, preventing the system from measuring if the user operates outside the compensator range.

For high measurement requirements Leica Geosystems provides additional digital levels like Leica DNA03/10. For further information please visit our homepage www.leica-geosystems.com/digitallevels



APPLICATIONS	Sprinter 100	Sprinter 100M	Sprinter 200	Sprinter 200M
Error-free levelling for all construction applications, e.g. for construction off-road, railways and buildings	Х	Х	Х	x
Error-free levelling for all construction applications with demand for data storage and transfer,e.g road & building construction	-	X	-	Х
High accuracy levelling in all application areas, e.g. road & building construction, civil engineering,topography and cadastral	-	-	Х	х
High accuracy levelling in all areas with demand for data storage and transfer,e.g architecture and engineers survey	-	-	-	Х
FEATURES				
Optical staff reading	Х	Х	Х	Х
Automatic staff reading	х	Х	Х	Х
Inverse staff measuring	Х	Х	Х	Х
Automatic calculation of heights & distances	Х	Х	Х	Х
Internal memory & online operations	-	х	-	Х
Line Levelling application software	-	Х	-	Х



06 Optical Levels

Leica Runner 20/24

Tough and Accurate

Runner 20/24 are two robust and valuepriced, automatic builder's levels. Designed to work hard on the job site. They are quick to set up, simple to use and very reliable.

The automatic compensator and the fast optics speed up measurements on site and increase accuracy.

Runner is the ideal construction level for site foremen, engineers, architects, landscape gardeners, carpenters, construction companies and many more.







Runner 24, Automatic Level With 24x magnification Standard deviation per km 2.0 mm (double-run levelling)

Order No: 727 586

CTP103, Aluminium Tripod

CLR101, Telescopic Level Staff 4m length, 4 sections, dual face E-graduation and mm-graduation

Medium duty aluminium tripod with carrying strap and side clamp screws

Order No: 726 833

Order No: 727 587



FEATURES	Runner 20	Runner 24	
Magnification	20x	24x	
Angle Measurement	360°	360°	
Standard deviation(per km double-run)	2.5 mm	2.0 mm	
Dust/ Water Protection	IP55	IP55	
Working Temperature	-20°C to +50°C	-20°C to +50°C	
Weight	2.0 kg	2.0 kg	

Leica NA700 Levels

Built for builders, engineers and surveyors levels

Nothing stops a Leica NA700 level. A short drop onto the ground, a fall into water, vibration from heavy machinery – with a Leica NA700 level you just carry on working. And, the 'best in class' optics enable you to always work as precisely as possible, even in twilight. The NA728 and NA730 have a rough/fine focus drive making your work even easier. What does this add up to? Reduced work downtime, thus translate into higher productivity, resulting in reliability and accuracy at an extremely reasonable price.



NA720, Automatic Level

20x telescopic magnification. The automatic level for all applications on the construction site

Order No: 641 982

NA724, Automatic Level

24x telescopic magnification for improved accuracy. Reliability and Robustness for the demanding construction user

Order No: 641 983

NA728, Automatic Level

28x telescopic magnification, precision compensator. The all-rounder. For building or engineering surveys

Order No: 641 984

NA730, Automatic Level

30x telescopic magnification. The most precise. Meets the highest standards in construction, engineering and topographic surveys

Order No: 641 985

BST01L, Aluminium Tripod

Light-duty aluminium tripod, with fast clamps. Extendible 178cm (5.8ft), weight 4.0kg (8.8lb)

Order No: 663 095

CLR101, Telescopic Level Staff 4m length, 4 sections, dual face E-graduation and mm-graduation

Order No: 727 587



FEATURES	NA720	NA724	NA728	NA730
Magnification	20x	24x	28x	30x
Angle Measurement	360°/400gon	360°/400gon	360°/400gon	360°/400gon
Standard deviation(per km double-run)	2.5 mm	2.0 mm	1.5 mm	1.0 mm
Dust/ Water Protection	IP57	IP57	IP57	IP57
Working Temperature	-20°C to +50°C	-20°C to +50°C	-20°C to +50°C	-20°C to +50°C
Weight	1.6 kg	1.6 kg	1.7 kg	1.7 kg





08 Optical Levels

Leica NA2/NAK2

The classical Level from Leica Geosystems

The NA2 universal automatic level meets all requirements-regarding precision, convenience and reliability. It was designed by surveyors and development engineers with years of experience that know what a field instrument has to be able to do. The NA2 soon pays for itself, because it can be used for all types of surveying job; on building sites for routine levelling, in engineering projects, and for geodetic control at all levels of accuracy.







FEATURES	NA2	NAK2
Magnification	32x	standard: 32x FOK73 eyepiece (optional): 40x
Angle Measurement	-	360°/400gon
Standard deviation (per km double-run)	0.7 mm/km (0.3 mm with parallel-plate micrometer)	0.7 mm/km (0.3 mm with parallel-plate micrometer)
Dust/ Water Protection	IP53	IP53
Working Temperature	-20°C to +50°C	-20°C to +50°C
Weight	2.4 kg	2.4 kg

Leica Geosystems Accessories for Levels

GST20, Wooden Tripod

Heavy duty, with carrying strap, side clamp screws and plumb bob. Proven long-life, twist-proof and good vibration characteristics. Robust well-established tripod for general use. Suitable for levels, lasers, total stations and GPS. Extendible 180cm (5.9ft), weight 6.4kg (14.1lb)

Order No: 296 632

GST40, Wooden Tripod

With rigid legs, length 1.70 m (5.6 ft), weight 6.0 kg (13.2lb) with accessories, for precision levelling

Order No: 328 422

GST4, Tripod Star

For setting up tripods on hard and slippery surfaces

Order No: 332 200

CLR102, Telescopic Level Staff

5m length, 4 sections, Dual face Egraduation and mm-graduation

Order No: 727 588

CLR103, Telescopic Level Staff 4m length, 4 sections, Dual face Vgraduation and mm-graduation

Order No: 731 123

CLR104, Telescopic Level staff 5m, 5 sections

Order No: 743 420









Staffs

2

BTL5D, Aluminium Telescopic Level Staff

Extendable to 5m, with cm-graduation on front and mm-graduation for internal dimensions on rear, with circular bubble, in transport bag

Order No: 663 131

BTL4D, Aluminium Telescopic Level Staff Extendable to 4m, with cm-graduation on front and mm-graduation for internal dimensions on rear, with circular bubble, in transport bag

Order No: 663 130

GPLE2N, Nedo invar levelling s 2m, with circular bubble	taff
3	Order No: 555 636
GPLE3N, Nedo invar levelling s 3m, with circular bubble	taff
	Order No: 555 637
GPLE3N, Nedo invar levelling s 3m with circular bubble, with ex certificate and lengh calibration	pansion coefficient
5	Order No: 560 172
GWL92N, Industrial levelling st Cm- graduation, 92 cm, invar sta bubble and 2 interchangeable ba	aff with circular
4	Order No: 559 615
GWL182N, Industrial levelling Cm- graduation, 182 cm, invar s	taff with circular
bubble and 2 interchangeable ba	
	Order No: 559 616













12 Digital Levels

Leica Sprinter

Error-free, Easy, Fast The New Standard for levelling at a breakthrough price

Measurements have never been so easy to perform as with the new Leica Sprinter Electronic Level. The Leica Sprinter allows users to perform their job quickly and efficiently.

Leica Sprinter is a reliable and accurate electronic level that provides error-free measurements. Optical reading is no longer needed but also possible. Press the red key and just let the electronic eye do it! The Leica Sprinter bar code automatically determines height and distance.

The Sprinter 100M/200M are provided with Line Levelling Application option to increase field efficiency, prompting and guiding users to execute observations sequentially. This option offers field procedures (including Intermediate sight & Foresight) practiced by many engineers and surveyors.







Use the Leica Sprinter to accelerate your levelling productivity in:

- Building Construction
- Road Construction
- Civil Engineering
- Topography and Cadastral Applications
- Agriculture
- Architecture
- Landscaping
- Dimensional Control
- Mining and Quarrying
- Tunnelling
- Wherever you need to level error-free and fast



Sprinter 100

Standard deviation 2.0mm, electronic level, with user manual, 4 pcs AA dry cells and container

Order No: 738 932

Sprinter 100M

Standard deviation 2.0mm, electronic level, with user manual, 4 pcs AA dry cells and container, incl. RS232 interface & internal memory

Order No: 738 933

Sprinter 200

Standard deviation 1.5mm, electronic level, with user manual, 4 pcs AA dry cells and container

Order No: 741 867

Sprinter 200M

Standard deviation 1.5mm, electronic level, with user manual, 4 pcs AA dry cells and container, incl. RS232 interface & internal memory

Order No: 741 868



GKL 25 Charger

For 4xAA(R6) rechargeable batteries, European version. + 4 AA(R6) SANYO 1.2V/2300mAh NiMH rechargeable batteries

Order No: 741 905



GSS 111 Dual face telescopic levelling staff 5m, 4 sections, Sprinter bar code/E-Scale cmgraduation, with circular bubble, in transport bag (Std. version)

Order No: 741 882

GSS 111-1, barcode / ft-graduation (Imperial version)

Order No: 741 883

GSS 111-2, barcode / 5mm-graduation (Japan version)

Order No: 741 885

GSS 112-3, barcode / E-Scale cm-graduation (UK version)

4 m, 4 section staff

Order No: 741 884

GSS 112-5, barcode / 2mm-graduation (Spain version)

Order No: 741 886

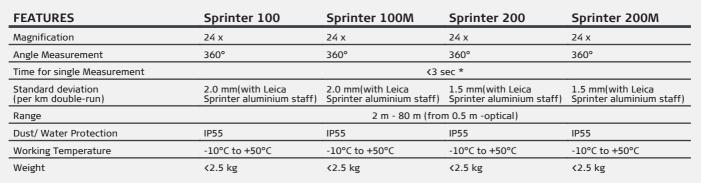
CTP103, Aluminium Tripod Medium duty aluminium tripod with c

Medium duty aluminium tripod with carrying strap and side clamp screws

Order No: 726 833

Upgrade Options for Sprinter 100M/200M Line Levelling application program for Sprinter 100M/200M

Order No: 751 747



* for range up to 80m performed under normal light conditions

14 Laser Overview

Leica Geosystems Construction Laser

Whether it's general construction, pipe laying, machine control, or interior walls and ceilings, our lasers are built to handle any environment.

All construction lasers are high technology and high precision tools. Compare these features and you'll see why our Construction lasers set the standard for durability and value.

Leica Geosystems lasers are water resistant that means all critical components are completely protected from all wet weather conditions. The aluminum base withstands rough handling and is highly resistant to abrasion and fracture.

Construction-tough components have all undergone rigorous testing to assure long life under harsh conditions.



What is the difference:

APPLICATIONS	Rugby 100	Rugby 100LR	Rugby 200
General construction: excavation, footing, concrete forming	Х	Х	Х
Civil engineering: parking lots, runways, sports field	-	Х	-
Interior construction	-	-	Х
Installing ceiling grids	-	-	Х
Transferring points from floor to ceiling	-	-	Х
Installing septic and gravity flow pipe for drainage	-	-	-
Machine control of excavators, graders, dozers and similar equipment	-	Х	-
Agricultural applications such as land levelling or tiling	-	Х	-
FEATURES			
Waterproof and dustproof	IPX-6	IPX-6	IPX-6
High impact composite housing	Х	Х	Х
Elevation alert	Х	Х	х
Working Range up to 750 m diameter	-	Х	-
Scan Modes	-	-	х
Remote Control	-	-	Х
Grade entry with display	-	-	-
Dual Grade	-	-	-





Leica Geosystems' Grade Lasers are the most accurate and reliable lasers for machine control applications that require precise grade. They can be used wherever level, single or dual grades are required, and are compatible with Leica Geosystems' 2D and 3D Machine Control Systems for ultimate grade control.

Leica Geosystems' pipe lasers are built with a rugged aluminum housing and perform powerfully even in tough jobsite conditions. It easily sets up in smallest inverts. They are perfect for storm and sanitary sewer construction, gravity flow pipe lines and wherever line and grade is required.

Work with confidence with the Construction lasers from Leica Geosystems.



APPLICATIONS	Rugby 300 SG	Rugby 400 DG
General construction: excavation, footing, concrete forming	Х	х
Civil engineering: parking lots, runways, sports field	Х	Х
Interior construction	-	-
Installing ceiling grids	-	-
Transferring points from floor to ceiling	-	-
Installing septic and gravity flow pipe for drainage	Х	Х
Machine control of excavators, graders, dozers and similar equipment	Х	Х
Agricultural applications such as land levelling or tiling	Х	х
FEATURES		
Waterproof and dustproof	IPX-7	IPX-7
High impact composite housing	Х	X
Elevation alert	Х	Х
Working Range up to 750 m diameter	Х	Х
Scan Modes	-	-
Remote Control	-	Х
Grade entry with display	Х	х
Dual Grade	-	Х



16 Rotating Lasers

Leica Rugby 100/100LR/200

The rugged Family of Construction Lasers

You already know the value of lasers on the job site. They make faster work of any layout job while eliminating costly errors and downtime. Once they were a "nice to have", now they are a competitive "must have" to get the job done right and get off the site as fast as possible. One look at these automatic, self-levelling, horizontal and vertical levelling tools and you know it's a different breed.



1



Leica Rugby 100*

Automatic self-levelling Laser for General Construction

Including: Rugby 100 Horizontal Laser, Alkaline Battery Set, Rod-Eye Pro Laser Sensor with Clamp and Carrying Case



Order No: 731 558

Leica Rugby 100 LR*

Automatic self-levelling Laser for General Construction & Machine Automation

Including: Rugby 100 Long Range Horizontal Laser, Alkaline Battery Set, Rod-Eye Pro Laser Sensor with Clamp and Carrying Case

Order No: 733 621

Leica Rugby 200*

Automatic self-levelling Laser for General and Interior Construction

Including: Rugby 200 Horizontal and Vertical Laser (visible beam), Laydown Foot Attachment, Alkaline Battery Set with Holder and Standard Carrying Case



Order No: 734 159

*Leica Geosystems's warranty offers complete coverage of the internal self-levelling system no matter what. Should any accident or knockdown occur, all repairs to the internal assembly will be done at no charge.











Why Rugby is the toughest Player on the Field

- Water resistant: all critical components completely protected from wet all weather conditions
- Housing made from co-molded rubber and high impact plastic
- Aluminum base withstands rough handling and is highly resistant to abrasion and fracture
- Construction-tough components have all undergone rigorous testing to assure long life under harsh conditions
- Enclosed head means no worries about contamination of critical interior parts
- Rugged, high-impact strength polymer carrying case
- 24 month warranty



FEATURES	Rugby 100	Rugby 100LR	Rugby 200
Working Range	300 m	750 m	300 m
Accuracy	± 2.6 mm @ 30 m	± 1.5 mm @ 30 m	± 1.5 mm @ 30 m
Self-levelling	н	н	H+V
Align Beam	No	No	Yes
Scan function	No	No	Yes
Waterproof	IPX-6	IPX-6	IPX-6
Working Temperature	-20°C to +50°C	-20°C to +50°C	-20°C to +50°C
Weight	2.5 kg	2.5 kg	2.5 kg

18 Rotating Lasers

Leica Rugby 300SG / 400DG

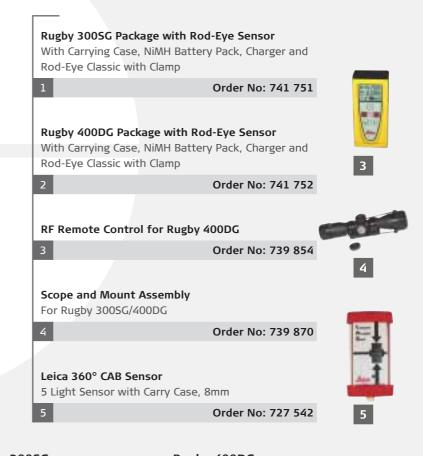




When accuracy is the goal, Rugby makes the grade

Rugged and accurate, the Rugby 300 SG (Single Grade) and the Rugby 400 DG (Dual Grade) lasers are the optimal solution for precise grade control. They can be used wherever level, single or dual grades are required, and are compatible with Leica Geosystems' 2D and 3D Machine Control Systems for ultimate grade control.* Their extensive features will ensure both material and labor savings, increasing your bottom line. Leica Geosystems' Grade Lasers are the most accurate and reliable lasers for machine control applications that require precise grade.

*The Rugby's are compatible with Leica GradeSmart, Leica 360° Cab Sensor and Leica MC200 Depthmaster. For more information please vistit our homepage www.leica-geosystems.com.



FEATURES	Rugby 300SG	Rugby 400DG
Working Range	750 m	750 m
Accuracy	± 1.6 mm @ 30 m	± 1.6 mm @ 30 m
Self-levelling	H+Grade	H+Grade
Grade Capability	-5 to +25% in one axis	-5 to + 25% in either axis -5 to +15% in both axis
Waterproof	IPX-7	IPX-7
Operating Temperature	-20° C to +50° C	-20° C to +50° C
Weight	5 kg	5 kg

Leica Piper 100/200

Rock solid construction, outstanding performance in a compact package

Built with a rugged aluminum housing, these pipe lasers perform powerfully even in tough jobsite conditions. Powerful and compact, the Leica Piper is the only pipe laser that fits inside a 100 mm (four inch) pipe.

- Automatic grade compensation
- Long battery life
- Bright, powerful beam
- Large, easy to read display
- Alignmaster™ Automatic target recognition (Piper 200)



... in the manhole



... in the pipe



Piper 100 with Remote, Target, and Li-Ion Battery

Consisting of: Piper 100, Laser with Carrying Case, IR Remote Control, Target Assy with small or large red insert, Lithium-Ion Battery (GEB221), 4Ah, Charger Li-Ion (GKL211),incl. AC adapter, car adapter and User manual



Order No: 748 704

Piper 200 with Alignmaster™, Remote, Target, and Li-Ion Battery

Consisting of: Piper 200, Laser with Carrying Case, IR Remote Control, Target Assy with small or large red insert, Lithium-Ion Battery (GEB221), Charger Li -Ion (GKL211) (incl. AC adapter and car adapter), User manual

Order No: 748 710

Target Insert, small Target insert 150-300mm, red

Order No: 725 920

Target Insert, large Target Insert 400-550mm, red

Order No: 725 876

IR Remote Control

Order No: 746 157

20 Accessories

Leica Geosystems Accessories for Lasers



Carrying Case for Rugby 300SG

Order No: 744 365

Carrying Case for Rugby 400DG

Order No: 744 366

Battery NiMH Pack for Rugby 300SG/400DG.

Order No: 739 855

Charger NiMH for Rugby 300SG/400DG (including separate power cable)

Order No: 741 349

GLS11, Professional Series Telescopic Reflector Pole 2.15m With circular bubble, cm- and ft-graduation, extends to 2,15m

Order No: 385 500

GPR112, Basic series circular prism

Order No: 753 492

LAT 195, Crankable Laser Tripod, 195cm Order No: 663 099



Carrying Case for Piper 100		
	Order No: 746	155
Carrying Case for Piper 200		
	Order No: 746	156
Trivet Assembly with Mounting	Bracket	
	Order No: 746	158
Mounting Bracket		
	Order No: 746	159
Foot, 6" / 150 mm Piper		
	Order No: 746	161
Foot, 8" / 200 mm Piper		
	Order No: 746	162
Foot, 9" / 225 mm Piper	Orden Nev 7/(1	
	Order No: 746	103
Foot, 10" / 250 mm Piper		
	Order No: 746	164
Foot, 12" / 300 mm Piper		
	Order No: 746	165



22 Underground Service Locator

Leica Digisystem

Safe and fast location of underground services

Every year, site workers are injured due to inadvertently striking buried electricity cables or gas pipelines. With the Digisystem operators can locate, trace and mark underground services precisely and reliably prior to excavation. The Digisystem increases your onsite safety and saves effort and money. Several vital safety features built into the Digicat™ 100 and 200 models are rarely found in similarly priced units from other manufacturers.

- Digital signal processing robust and error free location in the construction environment
- Easy to use requires only minimal training
- Robust, lightweight and waterproof designed for tough working conditions
- Always starts in power mode at maximum sensitivity – ensures safest operating conditions
- 8 and 33 kHz tracing modes, depth estimation to 3m, accuracy typically better than ±10% (Digicat™ 200) – maximum flexibility
- Highly visible digital LED display swift service location



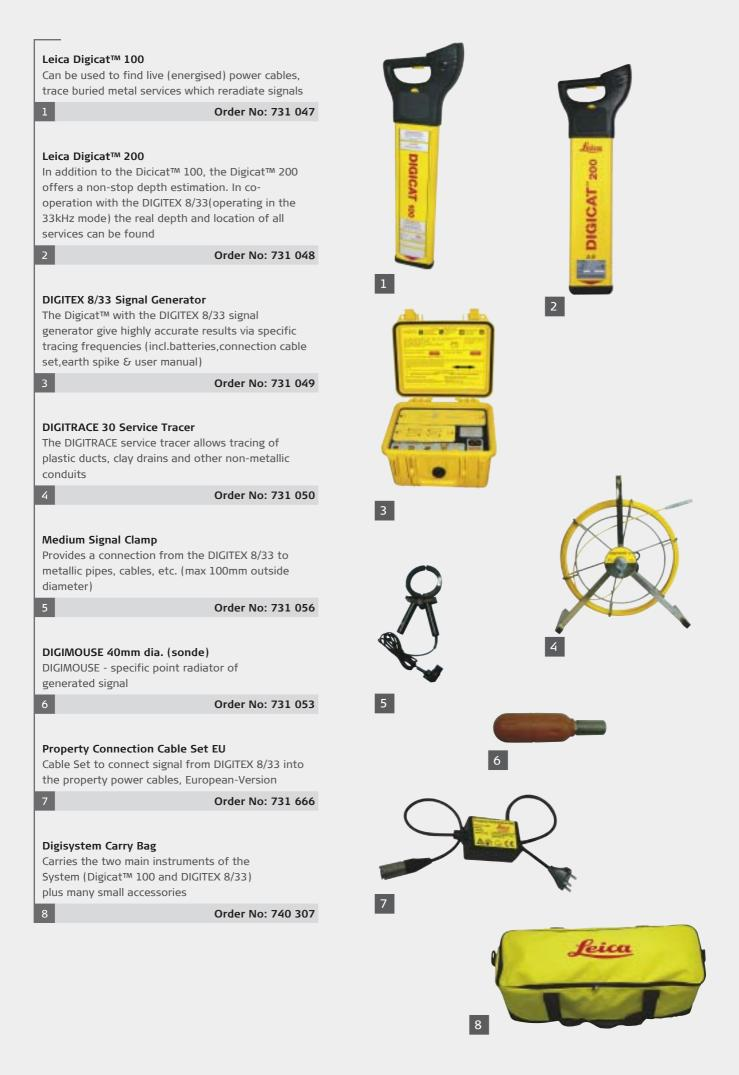


The Digisystem offers 3 selectable operating modes

Power mode: locates power signals radiated by energised cables.

Radio mode: traces signals originating from distant radio transmitters. These radio signals penetrate the ground and are re-radiated by buried metallic cables and pipes.

Generator mode (8 and 33 kHz): locates a distinctive signal applied by the DIGITEX 8/33 dual frequency signal generator to a metallic underground conductor.



24 Laser Distancemeter

Leica Disto™ Family

Leica Disto™ A3

Robustness and easy handling are the defining characteristics of this instrument. In addition to the wellknown shortcut keys, are the minimum and maximum measurement functions, which enable horizontal and diagonal measurements e.g. in corners. The built in Power Range Technology™ permits making measurements of up to 80 m without target plates. This makes the robust one outdoor capable. To keep you from forgetting your measured values, there is also a memory function.

Order No: 740 687





Leica Disto™ A5

The Leica Disto™ A5 model stands out thanks, both to its ergonomic design and the soft rubber grip that allows it to sit well in the hand. With the unique end piece, wide range of additional functions and integrated viewfinder, you are fully equipped to tackle any measuring task. The most common calculating functions are quickly and easily accessed via the corresponding shortcut keys.

Order No: 740 689

Leica Disto™ A6

With the Leica Disto™ A6 you are equipped to meet the demands of any situation. Measuring does not end with displaying the measured values on the Leica Disto™ A6, the data can be electronically transferred to a Pocket PC or Laptop for immediate processing.

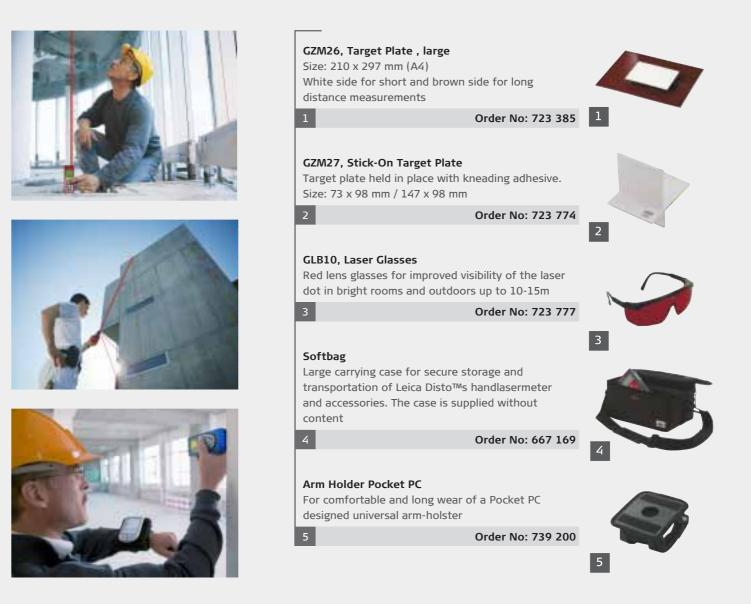
Included in the scope of delivery is the software Disto™ transfer. It transfers your measured data to Excel®, Word®, AutoCAD® orto other programs. Find out more about software providers with customised programs at: www.disto.com.

Order No: 751 961



3

3



Technical Data	Disto A3	Disto A5	Disto A6
Typical measuring accuracy	± 1.5 mm	± 2.0 mm	± 1.5 mm
Range	0.05 m to 100	0.05 m to 200	0.05 m to 200
Power Range Technology®	•	•	•
Measuring units	0.000 m, 0.00 m, 0.00 ft, 0.00 1/16 ft in, 0'00'' 1/16, 0.0 in, 0 1/16 in	0.000 m, 0.00 m, 0 mm, 0.00 ft, 0.00 1/32 ft in, 0'00'' 1/32, 0.0 in, 0 1/32 in	0.000 m, 0.00 m, 0 mm, 0.00 ft, 0.00 1/32 ft in, 0'00'' 1/32, 0.0 in, 0 1/32 in
Distance in m Laser dot diameter in mm		10, 50, 100 m 6, 30, 60 mm	
Area, volume measurement	•	•	•
Room calculation		•	•
Indirect distance measurements		•	•
Addition / subtraction	•	•	•
Store constant values		1	1
Interface			Bluetooth® Wireless Technology
Multifunctional end piece		•	•
Built in telescopic view-finder		•	•
Measurements perset of batteries	Up to 5000	Up to 10000	Up to 10000 (reduced in Bluetooth® operating mode)
Spray proof / dust protected IP54	•	•	•
Weight with batteries	145 g	241 g	270 g

26 Machine Automation

Machine Automation Solutions

Whether you need simple laser height detection for excavators or need to control a concrete slipform paver to millimetres, Leica Geosystems can help you optimise site productivity with a complete range of machine automation solutions. Designed for construction applications such as bulk earthworks, excavation, fine-grading and paving. All our 1D/2D systems can be upgraded to full 3D control.

2D Machine Automation Solutions

Leica MC200 Depthmaster

MC200 Depthmaster is a machine control receiver with patented plumb indicator. The receiver receives the laser beam and shows the deviation signal on the display or/and send it to the Panel. It can be used for house building, with farm drainage machines, back-hoe excavators, milling machines and plows.

Leica MC200 Digger


MC200 Digger is a guidance solution for excavators and provides real-time dig depth and reach information on an easy-to-read graphical display mounted in the cab. At the same time, the system is weighing and logging material moved automatically without user interaction. It can be used e.g. for jobs as footers, trenching, layering, creating embankments, working on blind cuts or underwater.







Leica GradeSmart is an universal machine control system for all grading machines. With interchangeability between different machine types, GradeSmart will dramatically increase your machine fleet efficiency. Easy hardware and software set-ups, advanced pilot valve control, an integrated hydraulic tuning system and automated troubleshooting support you in all grading tasks.





Whether you are grading, digging or paving, you need a flexible and integrated approach to completing a job on time and to budget. Leica Geosystems Machine Automation includes guidance and automatic solutions you know and trust to have you working fast and smart.

So when you talk about increasing productivity, remember Leica Geosystems Machine Automation has a complete solution:





Visit our website at www.leica-geosystems.com or call your local Leica Geosystems dealer.

Leica GradeSmart 3D

a special solution for dozing and grading applications

Leica DigSmart 3D

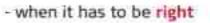
a smart machine guidance solution for excavators used in the construction business

Leica PaveSmart 3D

a Curb & Gutter control system offering a total jobsite flexibility and mobility

Leica MNS1200 GNSS Solution

a machine navigation solution optimising working around trees, in canyons, mines and sites with overhead obstructions





28 Machine Automation

Leica MC200 Depthmaster

Low cost depth indication system

Together with a rotating laser the excavator sensor MC200 Depthmaster provides accurate elevation control and a unique, patented, built-in vertical plumb indicator for consistent accuracy. Constant Accuracy Band (C.A.B.) technology used in the MC200 Depthmaster receives the laser signal and electronically maintains consistent accuracy over distance.

MC200 Depthmaster Excavator Sensor with Clamp-on Brackets

Package includes MC200 Depthmaster with Carrying Case, Battery Pack Ni-Cad for Depthmaster, Clampon Bracket for DM200 (2x), Charger 220V and User Manual

Order No: 742 438

MC200 Depthmaster Excavator Sensor with Magnetic Bracket

1

Package includes MC200 Depthmaster with Carrying Case, Battery Pack Ni-Cad for Depthmaster, Magnetic Bracket for DM200, Charger 220V and User Manual

Order No: 742 440





Main Features at a Glance

- CONSTANT ACCURACY BAND (CAB) Maintains 'ongrade'accuracy regardless of operating distances spot size, or rotating laser type, either ±1/6" (4 mm) or ±1/2" (12 mm) depending on jobsite requirements.
- MIRROR IMAGE MOUNTING Front or rear display panel of the MC200 Depthmaster are the same for mounting on either side of the machine.
- MEMORY When the MC200 Depthmaster is out of the range of the lasers a LED will blink indicating which way to move the sensor to reacquire the laser.
- SHAKE TO WAKE The unique 'SHAKE TO WAKE' system turns off non-essential electronics after 5 minutes of non-use. It automatically turns back on when your machine begins to move again.
- POLE MOUNT When used with the optional clamp-on assemblies, the MC200 Depthmaster can be mounted on any machine.
- MAGNETIC MOUNT The MC200 Depthmaster is extremely convenient with its powerful magnetic mount. It takes seconds to attach to the machine. No drilling or welding is required.

Leica MC200 Digger

The excavatior guidance solution with Dual Slope option

MC200 Digger provides excavator operators with real-time depth, slope and reach information, in relation to any reference, on an easy-to-read graphical display MC200 control panel mounted in the cab.

At the same time, the system is weighing and logging material moved automatically without user interaction.



As your business grows so too can MC200 Digger:

Features

- Graphical MC200 Operator Control Panel
- CANbus sensors
- Metric or US units
- Height/depth alarms
- Dual axis tilt bucket (IP67)

Optional

- Underwater dual axis tilt bucket sensor (IP68)
- Laser catcher
- 3rd boom sensor
- Dual slope
- Weighing
- Upgrade to DigSmart 3D
- Light bar

MC200 Digger Lite Package

Complete Digger Package includes Operator Display for MC200, 6.4", Boom 1 angle sensor ID64, Boom 2 angle sensor ID65, Bucket sensor XY-connector IP67, Junctionbox MC200 (Weighing/Rotation), 2 Straight Cables for angle sensor, Cable last angle sensor-Junctionbox, Cable for Power Supply, 2 Brackets for angle sensor / Laser Catcher, Bracket for Bucket sensor, Protection cab for Bucket sensor and cable tie, long

Order No: 749 697

MC200 Digger Pro Package

This Digger Package includes the same as the "Lite" Package and additionally 1 Machine Chassis sensor XY, 1 Straight Cable for angle sensor, 1 Bracket for angle sensor / Laser Catcher

Order No: 749 698

MC200 Digger Dual Slope Package

This Digger Package includes the same as the "Lite" Package and additionally 1 Machine Chassis sensor XY, 1 Straight Cable for angle sensor, 1 Bracket for angle sensor / Laser Catcher, Rotation sensor, Cable for Rotation sensor, MMM200, 1m rigid mast, aluminium, incl. mounting bracket, Bracket for Rotation sensor

Order No: 749 699









Total Stations 30

Leica Geosystems Total Stations

Easily affordable, tough total stations, built specially for site work. Use them even without experience, for fast, reliable angle & distance measurements, stake out and simple routines for standard building and construction tasks.

The era of purely mechanical or optical instruments is over. This is the digital era where digital instruments are needed to remain competitive.

Whether you have to precisely layout a construction site, perform control measurement or collect height and angle data - Leica Geosystems offers the right total station for your construction application.



APPLICATIONS & FEATURES	Builder T100	Builder T200	Builder R100	Builder R200	Builder R100M	Builder R200M
Alignment	x	х	х	х	х	Х
Defining Angles	х	х	х	x	Х	х
Plumbing	х	х	х	х	х	х
Measure or define slopes	x	х	х	х	х	Х
Distance Measurement	-	-	Х	х	х	Х
Layout	-	-	х	х	х	Х
Measure as-built	-	-	х	х	х	Х
Measure size and perimeter of an area	-	-	Х	х	Х	Х
Compute a block volume	-	-	х	х	х	Х
Determine tie distance and height difference	-	-	х	Х	Х	х
Determine indirect heights	-	-	х	х	х	Х
Connects to PC data logger, 3rd party software packages	-	-	-	-	Х	Х
Comfortably select layout data by picking points from the memory	-	-	-	-	Х	Х
Store data, no need for hand-writing them	-	-	-	-	Х	Х

All models are available in two accuracies: Builder T/R/R100M: 9" provides 4 mm accuracy on 100 m, Builder T/R/R200M: 6" provides 3 mm accuracy on 100 m



Measurements have never been so easy to perform as with a Leica Geosystems Total Station. The TPS Series allows beginners and professionals to do the job quickly and efficiently.

Especially the Leica TPS400/800 series are designed to meet your specific requirements. PinPoint EDM technology significantly improves productivity whilst maintaining maximum accuracy. Ease of use is guaranteed through an intuitive operation concept which allows beginners to become experts with ease.

Whether you want to survey a parcel of land or stake out on a construction site, a variety of application programs are available for quick results, whilst guaranteeing reliable measurements.



APPLICATIONS & FEATURES	TC400 models	TCR400 power models	TCR400 ultra models	TC800 models	TCR800 power models	TCR800 ultra models
	All TPS400 mode angle accuracies	els are available w s, 7", 5" and 3"	ith 3 different	All TPS800 mod angle accuracie	els are available w s, 5", 3" and 2"	ith 3 different
Alphanumeric Keyboard	-	-	-	х	х	х
Reflectorless measurement	-	х	Х	-	х	х
Long Range Reflectorless Measurement	-	-	Х	-	-	х
Plumbing	х	х	х	Х	х	Х
Survey points with coding	х	х	х	Х	х	х
Measure size and perimeter of an area	Х	х	Х	х	х	х
Compute block volume	х	х	х	Х	х	Х
Layout and measure as-built	х	х	х	Х	х	х
Determine station positions, instruments heights, hidden points, tie distance andheight differences, indirect heights	x	х	х	х	x	х
Reference Arc measurements	-	-	-	х	х	х
Coordinates calculations	-	-	-	X (option)	X (option)	X (option)
Road measurement and Stake-outs	-	-	-	X (option)	X (option)	X (option)
Offset measurement	х	х	х	х	х	х
Connects to PC data logger, 3rd party software packages	Х	х	Х	х	х	Х
Comfortably select layout data by picking points from the memory	Х	Х	Х	Х	х	Х
Store data, no need for hand-writing them	Х	Х	Х	х	х	Х

For high measurement requirements Leica Geosystems provides additional total stations like Leica TPS700. For further information please contact your dealer or visit our homepage www.leica-geosystems.com/totalstations . 32 Total Stations

Leica Builder

Built for Builders

With the Leica Builder, Leica Geosystems is aiming experts in the building sector who have up to now shied away from using professional measuring instruments. Its uniquely easy-to-operate control concept and the outstanding product performance accelerates common construction site jobs, e.g. layout or plumbing.

The rugged Builder stands up to the elements and takes all kinds of weather. And yet it's easily to transport in the carry case that holds most accessories in a single lightweight package.







Builder T100 SET

Theodolite with laser plummet, 1 keyboard, user manual, tribrach, battery adapter including 6 AA batteries and container

Order No: 747 827

Builder T200 SET

Theodolite with laser plummet, 1 keyboard, user manual, tribrach, battery adapter including 6 AA batteries and container

Order No: 747 828

Builder R100 SET

Theodolite with EDM, laser plummet, 1 keyboard, user manual, tribrach, battery adapter including 6 AA batteries, flat prisma, reflector pole and container

Order No: 747 829

Builder R200 SET

Theodolite with EDM, laser plummet, 1 keyboard, user manual, tribrach, battery adapter including 6 AA batteries, flat prisma, reflector pole and container

Order No: 747 830

Builder R100M SET

Theodolite with EDM, internal memory, serial RS232 interface, laser plummet, 1 keyboard, user manual, tribrach, battery adapter including 6 AA batteries, flat prisma, reflector pole, Lemo to USB transfer cable and container

Order No: 747 831

Builder R200M SET

Theodolite with EDM, internal memory, serial RS232 interface, laser plummet, 1 keyboard, user manual, tribrach, battery adapter including 6 AA batteries, flat prisma, reflector pole, Lemo to USB transfer cable and container

Order No: 747 832



Multilingual function

The Leica Builder is the only instrument of its class with multiple languages onboard. This allows the user to choose the preferred language simply and with only one keystroke, for improved efficiency and convenience.

direct.dxf

.dxf

With "Direct.dxf" functionality, data can be read directly from the instrument in dxf-format and read into AutoCAD® on a PC without any intermediate steps. Coordinates and point numbers can be stored in different layers.



GEB111, NiMH Plug-in Battery 6V/2.1Ah Rechargeable camcorder type battery (for Builder, TPS400/700/800, RCS1100, DNA03/10)

Order No: 667 318

GTS, Second Keyboard

2nd keyboard, for Builder instruments, for telescope position 2, fitted

Order No: 747 942

GKL112, Basic Series Charger, NiMH

Budget priced charger for single GEB111/121 battery. Car adapter cable is included

Order No: 734 753

GFU15, Bluetooth® Kit

Including Bluetooth® module, charger, protection cover and tripod hook

Order No: 821 6666



Your Builder is Ready to go

No matter which Builder you choose, you'll always get a complete set you can start your job with.

FEATURES	Builder T100	Builder T200	Builder R100	Builder R200	Builder R100M	Builder R200M
Angle measurements (Hz, V)						
Standard deviation (ISO 17123-3)	9" (directional deviation 4 mm at 100 m)	6" (directional deviation 3 mm at 100 m)	9" (directional deviation 4 mm at 100 m)	6" (directional deviation 3 mm at 100 m)	9" (directional deviation 4 mm at 100 m)	6" (directional deviation 3 mm at 100 m)
Compensator		_		lectronic range +/-4'		
Telescope						
Magnification	30 x					
Field of view	2.4m @ 100m	2.4m @ 100m	2.7m @ 100m (with EDM)			
Distance Measurement		_	_			
Standard Deviation (ISO 17123-3)	-	-	3 mm +2 ppm	3 mm +2 ppm	3 mm + 2 ppm	3 mm + 2 ppm
Range On Kodak Grey Card On flat prism	-	-	80m 250m	80m 250m	80m 250m	80m 250m
Laser plummet (Precision)	1.5 mm @ 1.5 m					
Internal memory	-	-	-	-	10 000 Data blocks	10 000 Data blocks
Interface	-	-	-	-	RS232/USB up to 19'200 Baud	RS232/USB up to 19'200 Baud
Dust and Rain	IP54	IP54	IP54	IP54	IP54	IP54



2

34 Total Stations

Leica TPS400



Easy, quick and reliable

The Leica TPS400 Series is specifically designed for the construction site. It is very easy to use and impresses by a high level of functionality. With a laser plummet and electronic level the instrument is quickly set up and ready to measure.

The proven endless fine drive and the accurate telescope with 30-times magnification precisely targets each measuring point. The integrated electronic distance meter measures to target plates, prisms or even reflectorless to any given surface.

Now with the new TCR400ultra versions reflectorless measurements up to more than 500 m are possible.



Leica TC407

7"(2mgon) total station, 1 keyboard, user manual and container

Order No: 725 552

Leica TC405 5"(1.5mgon) total station, 1 keyboard, user manual and container

Order No: 725 553

Leica TC403

3"(1mgon) total station, 1 keyboard, user manual and container

Order No: 725 554

Leica TCR407power

7"(2mgon) total station with reflectorless EDM, 1 keyboard, user manual and container

Order No: 737 919

Leica TCR405power

5"(1.5mgon) total station with reflectorless EDM, 1 keyboard, user manual and container

Order No: 737 920

Leica TCR403power

3"(1mgon) total station with reflectorless EDM, 1 keyboard, user manual and container

Order No: 737 921

Leica TCR407ultra

7"(2mgon) totalstation with extended-range reflectorless EDM, 1 keyboard, user manual and container

Order No: 748 624

Leica TCR405ultra

5"(1.5mgon) totalstation with extended-range reflectorless EDM, 1 keyboard, user manual and container

Order No: 748 625

Leica TCR403ultra

3"(1mgon) totalstation with extended-range reflectorless EDM for measurements without reflector, 1 keyboard, user manual and container

Order No: 748 626

Leica TPS800



Powerful, efficient, reliable and intuitive

The Leica TPS800 is a true workhorse for all professionals who require an instrument that is easy to learn and optimised for field usage. The EDM provides long range measurement to all targets. All TPS800 will be delivered with more features than ever. The TPS800 is equipped with new keyboard, display and software. The display features high resolution and good readability under all light conditions.

Now even with the new TCR800ultra versions reflectorless measurements up to more than 500 m are possible.



Leica TC805

5"(1.5mgon), total station, 1 keyboard, user manual and container

Order No: 741 504

Leica TC803 3"(1mgon), total station, 1 keyboard, user manual and container

Order No: 741 503

Leica TC802

2"(0.6mgon), total station, 1 keyboard, user manual and container

Order No: 741 502

Leica TCR805power

5"(1.5mgon), total station with reflectorless EDM, 1 keyboard, user manual and container

Order No: 741 507

Leica TCR803power

3"(1mgon), total station with reflectorless EDM, 1 keyboard, user manual and container

Order No: 741 506

Leica TCR802power

2"(0.6mgon), total station with reflectorless EDM, 1 keyboard, user manual and container

Order No: 741 505

Leica TCR805ultra

5"(1.5mgon), total station with extended-range reflectorless EDM for measurements without reflector, 1 keyboard, user manual and container

Order No: 748 605

Leica TCR803ultra

3"(1mgon), total station with extended-range reflectorless EDM, 1 keyboard, user manual and container

Order No: 748 606

Leica TCR802ultra

2"(0.6mgon), total station with extended-range reflectorless EDM, 1 keyboard, user manual and container

Order No: 748 607

36 Total Stations

Features of TPS400/800

PinPoint – Reflectorless Distance measurement



The PinPoint technology enables a reflectorless distance measurement to any surface and an exceptional range of over 500 m ("ultra"-models).

Direct.dxf \bigcirc direct.dxf

With "Direct.dxf" functionality, data can be read directly from the instrument in dxf-format and read into AutoCAD® on a PC without any intermediate steps. Coordinates, codes and point numbers can be stored in different layers.

Theft-protection



The PIN-code feature prevent unauthorized persons from using the instrument. Without correct code, the equipment can't be operated, data erased and makes it unattractive to steal.


GFU15, Bluetooth® Kit

Including Bluetooth® module, charger, protection cover and tripod hook



Order No: 821 6666

EGL3, Electronic Guide Light For stake-out with all TPS400/800 instruments





GST19-V2, Second Keyboard

2nd keyboard for dual face measurements for all TPS400 instruments

Order No: 733 370

GTS21, Second Keyboard

4

2nd keyboard for all TPS800 instruments, for telescope position 2

Order No: 741 495



Basic Set of Accessories TPS400/800

Consisting of: 1 Tribrach (GDF111-1), 2 Batteries (GEB111), 1 Charger (GKL112), 1 Data transfer cable Lemo/USB (GEV189), 1 Miniprism Set (GMP111), 1 Instrument height meter (GHM007)

Order No: 730 484



FEATURES	TPS403	TPS405	TPS407	TPS802	TPS803	TPS805	
Angle measurements (Hz, V)							
Standard deviation (ISO 17123-3)	3" (1mgon) 5" (1.5mgon)	7" (2mgon)	2" (0.6mgon)	3" (1mgon)	5" (1.5mgon)	
Compensator	I	Electronic 2 axis oil cor	npensator	Elect	ronic 2 axis oil co	mpensator	
Infrared Distance measurement (IR)							
Measuring range with circular prism 3'500m GPR1			3'500m				
Measuring with reflective foil (60 mm x 60mm)		250m		250m			
Standard deviation (ISO 17123-4) (fine/quick/tracking)			/5mm + 2ppm	2mm + 2ppm/5mm + 2ppm/5mm + 2ppm			
Time for a measurement (fine/quick/tracking)		< 1 sec/< 0.5 sec/< 0.15 sec			< 1 sec/< 0.5 sec/< 0.15 sec		
PinPoint-Reflectorless Distance measu	rement (RL)						
Range PinPoint R100("power")		170 m (90% reflective)			170 m (90% reflective)		
Range PinPoint R300 ("ultra")		> 500 m (90% reflective)		> 500 m (90% reflective)			
Internal data storage		10'000 data blo	cks	<s 10'000="" blocks<="" data="" td=""></s>			
Interface		RS232			RS232		
Display Graphics 160 x 280 pixels, Alphanumeric 8 lines x 31 characters		ls, 1 characters	160 x 280 pixels, Alphanumeric 8 lines x 31 characters		els, 1 characters		
Temperature range	-2	-20° C to +50° C (-4° F to +122° F)		-20° C to +50° C (-4° F to +122° F		to +122° F)	
Dust and splash proof (IEC 60529)		IP54		IP54			
Applications	Surveying • Reference line • Remote Height • Stake out • Free Station • Tie Distance • Hidden Point • Area (plan) • Target Offset • Volume Surveying & Orientation • Referen Remote Height • Stake Distance • Hidden Point • Construction • Target Offset			Free Station • Tie a (3D) & Volume •			

COGO • Road 2D

Leica GPS900

Big ambitions on a budget

The Leica GPS900 uses Leica Geosystems' proven GPS technology. Consisting of a Leica RX900 Controller and a Leica ATX900 GPS Antenna the all -on-the-pole GPS900 RTK rover is ideal for oneperson stakeout, topographic tasks and for a wide range of jobs including foundation and drainage work and as-built surveys. Import and export functionality allows the instrument to be compatible with Leica TPS400 and Leica TPS800.





Stakeout

Stakeout points and digital terrain models (DTMs) with the stakeout program. Navigate directly using the map-view or using the large bull's-eye.



Topographic Survey

Record points with or without code and attribute information. Set criteria and measure points automatically. View the survey in the large, graphical map-view display. Use the Survey program for detail, topo, title surveys etc.

Alignment

Stakeout relative to a 3D alignment using the RoadRunner Lite option. Points can be staked out at any chainage (stationing) and offset. Work with any combination of geometric elements.

38 GPS Systems

Leica GPS900

Leica RX900 Controller

WinCE GPS900 Controller with battery compartment, touch screen, alpha keyboard, stylus for touch screen, user manual. Controller for the ATX900

Order No: 748 414

Leica ATX900 GPS Antenna L1/L2 GPS Antenna for GPS900. To be used together with the RX900 controller

Order No: 748 415

GLS30, carbon-fibre pole

GPS telescopic carbon-fibre pole with circular bubble and 5/8" screw, snap-locks at 2.00 m

Order No: 752 292

GSW596, RX900 Software Application

For Volume Calculations

Order No: 754 872

GST05L, Aluminium Tripod

Medium-duty tripod, with shoulder strap. Suitable for levels, lasers, medium weight total stations and GPS.

Extendible 176cm (5.7ft), weight 4.6kg (10.1lb)

Order No: 563 630





GPS900 Package

GPS900 is available in a variety of packages that contain the GPS900 and all necessary accessories. Please contact your dealer or Leica Geosystems representative for more information.



FEATURES

GPS technology	SmartTrack dual frequency 12 L1 + 12 L2
ATX900 GPS Antenna	Built-in groundplane with SmartCheck and Bluetooth® wireless technology
RX900 Controller	1/4 VGA Touch screen, Windows CE 5.0, 256 MB internal memory Bluetooth® wireless technology, RTK range: 2500 m
SmartCheck	Horizontal accuracy: 10 mm +1 ppm, kinematic Vertical accuracy: 20 mm +1 ppm, kinematic Position update rate: 1 Hz standard, option up to 2 Hz
Power supply	Li-Ion 1.9 Ah/7.2 V for GPS900 rover. Ni-MH 8.0 Ah/12 V for GPS900 reference setup. Power RTK rover for about 5 hours.
Temperature ISO9022, MIL-STD-810F	Operation: -30°C to +65°C Storage: -40°C to +80°C
Protection against water, dust and sand, IP67 (IEC60529), MIL-STD-810F	Waterproof to 1 m temporary submersion Dust tight
Weight	ATX900: 0.96 kg, RX900: 0.71 kg Entire GPS900 RTK rover: 3.49 kg

Leica Geosystems - Nothing is really closer

Australia C.R. Kennedy & Company Pty.Ltd Pvrmont Phone: +61 2 9518-9700 Fax: +61 2 9518-9711

Austria

Rudolf & August Rost Wien Phone: +43 1 981 22-0 Fax: +43 1 981 22-50

Belgium Leica Geosystems NV/SA Diegem Phone: +32 2 2090700 Fax: +32 2 2090701

Canada

Leica Geosystems Ltd. Willowdale Phone: +1 416 497 2460 Fax.: +1 416 497 8516

China P.R.

Leica Geosystems AG, Representative Office Beijing Phone: +86 10 8525 1838 Fax: +86 10 8525 1836

Denmark

Leica Geosystems A/S Herlev Phone: +45 44 54 02 02 Fax: +45 44 45 02 22

Finland

Leica Nilomark OY Esdoo Phone: +358 9 6153 555 Fax: +358 9 5022 398

France

Leica Geosystems Sarl Le Pecq Cedex Phone: +33 (0)1 30 09 17 00 Fax: +33 (0)1 30 09 17 01

Germany Leica Geosystems GmbH Vertrieb

München Phone: + 49 (0) 89 / 1498 100 Fax: + 49 (0) 89 / 1498 10 33

Hong Kong

Leica Geosystems Ltd Phone: +852 2564 2299 Fax: +852 2564 4199

Ireland

Survey Instrument Services Ltd Dublin Phone: +353 1456 8650 Fax: +353 1 456 8653

Italy

Leica Geosystems S.p.A. Cornegliano Laudense Phone: + 39 0371 69731 Fax: + 39 0371 697333

lapan

Leica Geosystems K.K. Tokyo Phone: +81 3 5940 3033 Fax: +81 3 5940 3056

Korea, (Republic of) Leica Geosystems Korea Seoul Phone: +82 2 565 5251 Fax: +82 2 598 9686

Mexico Leica Geosystems S.A. de C.V. Mexico D.F. Phone: +525 563 5011 Fax: +525 611 3243

Netherlands

Leica Geosystems B.V. Rijswijk Phone: +31 70 307 89 00 Fax: +31 70 307 89 19

Norway Leica Geosystems AS Oslo Phone: +47 22 88 60 80 Fax: +47 22 88 60 81

Poland Leica Geosystems Sp. z o.o. Warsaw Phone: +48 22 3381534 Fax: +48 22 338 15 22

Portugal

Leica Geosystems, Lda., Sao Domingos de Rana Phone: +351 214 480 930 Fax: +351 214 480 931

Russia

Leica Geosystems 000 Moscow Phone: +7 95 234-5557 Fax: +7 95 234-5560

Spain

Leica Geosystems, S.L. Barcelona Phone: +34 934 949 440 Fax: +34 934 949 442

Sweden

Leica Geosystems AB Sollentuna Phone: +46 8 625 30 00 Fax: +46 8 625 3010

Switzerland

Leica Geosystems AG Glattbrugg Phone: +41 44 809 3311 Fax: +41 44 810 7937

United Kingdom

Leica Geosystems Ltd Milton Keynes Phone: +44 1908 256 500 Fax: +44 1908 246 259

USA

Disto

Leica Geosystems Inc. Norcross Phone: +1 770-326-9500 Fax: +1 770 447 0710

Other Countries:

Contact Headquarter Leica Geosystems AG Switzerland, Heerbrugg Phone: +41 71 727 3131 Fax: +41 71 727 4674

	Builder	TPS400/800	Piper	Rugby 100	Rugby 200	Rugby 300/400	A3/A5/A6	C DANGER >
Laser class 3R in accordance with IEC 60825-1 and EN 60825-1		Distance meter (PinPoint R100/R300)	•		•			LASER RADIATION - AVOID DIRECT EVE EXPOSURE GB-699mail/17a/W mar. CLASS Une LASER PRODUCT
Laser class Illa in accordance with FDA 21CFR CH.I § 1040			•		•			
Laser class 2 in accordance with IEC 60825-1 and EN 60825-1	• Distance meter (RL), Laser plummet	• Laser plummet		•	•		•	CAUTION LANER RADIANTON - DO NOT STATEORIO REAN
Laser class II in accordance with FDA 21CFR CH.I § 1040				•	•			Tecourt are property
Laser class 1 in accordance with IEC 60825-1 resp. EN 60825-1		Distance meter (IR)				•		
LED class 1 in accordance with IEC 60825-1		Guide light (EGL)						_

with IEC 60825-1 resp.EN 60825-1

The Bluetooth® word mark and logos are owned by Bluetooth SIG, Inc. and any use of such marks by Leica Geosystems AG is under license. Other trademarks and trade names are those of their respective owners.

Whether you have to precisely layout a construction site, perform control measurements, collect height and angle data, align concrete forms, install ceilings and partitions, lay gravity flow pipe, locate underground services or complete site preparation and earthworks – Leica Geosystems offers the right instrument, construction laser or machine control installation specifically designed for your construction application.

Easy-to-use, jobsite tough, accurate and reliable – Leica Geosystems instruments and lasers ensure the efficient use of your materials and resources. High quality products, such as optical and electronic levels, construction lasers, total stations and machine automation systems, provide fast results, keep you working and increase your profitability.

When it has to be right.

Illustrations, descriptions and technical data are not binding.all rights reserved. Printed in Germany - Copyright Leica Geosystems AG, Heerbrugg, Switzerland, 2006. 743133en - IX.06 - www.plum.de



Total Quality Management -Our commitment to total customer satisfaction.

Ask your local Leica Geosystems agent for more information about our TQM program.



Accessories

Construction

Lasers



Optica Levels



Optical & Digital Theodolites & Levels Total Stations



H

2D/3D Machine Automation





when it has to be right

	Artikel Nr.	Bezeichnung /Artikel	Preis /Einhe unverbindliche Aresempfehlung in Eu 22gt Atte
	746 162	Fuss, 6" / 150 mm Piper	7.00
	746 163	Fuss, 8" / 200 mm Piper	7.00
	746 164	Fuss, 10" / 250 mm Piper	10.00
	746 165	Fuss, 12" / 300 mm Piper	10.00
Catalog Seite 23	731 047	DIGICAT [TM] 100	790.00
	731 048	DIGICAT [TM] 200	960.00
	731 049	DIGITEX 8/33 Signal Generator	770.00
	731 050	DIGITRACE 30	960.00
	731 056 731 053	Signalklemme	250.00 (
	731 666	DIGIMOUSE Gebäudeanschluss Kabel UK	300.00 €
	740 307	DIGI System Tasche	140.00 €
Katalog Seite 24	740 687	Leica DISTO TM A3 Hand-Lasermeter	90.00 €
	740 689	Leica DISTOM A5 Hand-Lasermeter	299.00 €
	751 961	Leica DISTO™ A6 Hand-Lasermeter	429.00 €
Im Katalog nicht aufgeführt	750 700	Leica DISTO™ A2 Hand-Lasermeter	599.00 €
Im Katalog nicht aufgeführt	740 691	Leica DISTO™ A8 Hand-Lasermeter	189.00 €
atalog Seite 25	723 385	Zieltafel GZM26, groß	899.00 €
	723 774	Zieltafelsatz CZM27	22.00 €
	723 777	Laserpunkt-Sichtbrille	28.00 € 20.00 €
	667 169	Tragetasche, groß	33.00 €
	739 200	Armhalterung Pocket PC	36.00 €
atalog Seite 28	742 438	Depthmaster MC200 m. Magnethalterung	1,480.00€
	742 440	Depthmaster MC200 Baggerempfänger m. Magnethalterung	1,480.00 €
atalog Seite 29	749 697	MC200 Digger Lite Paket	A.6
	749.698	MC200 Digger Pro Paket	a.A.
	749 699	MC200 Digger "Dual Slope" Paket	a.A.
atalog Seite 32	747 827	Builder T100	2,675.00 €
	747 828	Builder T200	3.275.00 €
	747 829	Builder R100	5,175.00 €
	747 830	Builder R200	5,775.00 €
	747 831 747 832	Builder R100M	6,175.00 €
atalog Seite 33		Builder R200M	6.775.00 €
atalog serte 33	667 318 747 942	GEB111 Camcorder Batterie	60.00 €
	734 753	GTS 2.Tastatur	300.00 €
	821 6666	GKL112 Ladegerät GFU15 Bluetooth® Set	95.00 €
atalog Seite 34	725 552	TC407 Totalstation	435.00 €
Juing Seite 34	732 775	TC407 Totalstation incl. Standard Zubehör Set	6,330.00 €
	725 553	TC405 Totalstation	7,200.00 €
	732 776	TC405 Totalstation incl. Standard Zubehör Set	7,630.00 €
	725 554	TC403 Totalstation	8,500.00 €
	732 777	TC403 Totalstation incl. Standard Zubehör Set	8,930.00 €
	737 919	TCR407power Totalstation Reflektorlos	9,800.00 €
	739 131	TCR407power Totalstation Reflektorlos incl. Standard Zubehör Set	8,330.00 €
	737 920	TCR405power Totalstation Reflektorlos	9,200.00 €
	739 132	TCR405power Totalstation Reflektorlos incl. Standard Zubehör Set	9,630.00 €
	737 921	TCR403power Totalstation Reflektorlos	10,500.00 € 10,930.00 €
	739 133	TCR403power Totalstation Reflektorlos incl. Standard Zubehör Set	10,930.00 €
	748 624	TCR407ultra Totalstation Reflektorlos	9,680.00 €
	751 956	TCR407ultra Totalstation Reflektorlos incl. Standard Zubehör Set	10,550.00 €
	748 625	TCR405ultra Totalstation Reflektorlos	10,980.00 €
	751 955	TCR405ultra Totalstation Reflektorlos incl. Standard Zubehör Set	11,850.00 €
	748 626	TCR403ultra Totalstation Reflektorlos	12,280.00 €
tolog Colto 25	751 954	TCR403ultra Totalstation Reflektorlos incl. Standard Zubehör Set	13,150.00 €
talog Seite 35	741 504	TC805 Total Station im Behälter	9,700.00 €
	741 503	TC803 Total Station im Behälter	11,000.00 €
	741 502 741 507	TC802 Total Station im Behälter	12,300.00 €
	741 507	TCR805power Total Station im Behälter	12,300.00 €
	741 505	TCR803power Total Station im Behälter	13,600.00 €
	748 605	TCR802power Total Station im Behälter	14,900.00 €
	748 606	TCR805ultra Total Station im Behälter TCR803ultra Total Station im Behälter	13.650.00 €
	748 607	TCR802ultra Total Station im Behälter	14,950.00 €
talog Seite 36	821 6666	GFU15 Bluetooth® Set	16,300.00 €
	667 161	EGL3, Elektronische Zieleinweishilfe	435.00 €
	733 370	GST19-V2	350.00 €
	741 495	GTS21 2. Tastatur f. TPS800 montiert	310.00 €
	730 484	Zubehör-Set für TPS400	300.00 €
talog Seite 38	748 414	Leica RX900 Controller	750.00 €
- S a since a d	748 415	Leica ATX900 GPS Antenne	a.A.
	752 292	GLS30 ausziehbarer Fiberkarbon-Lotstock	a.A.
	754 872	GSW596 RX900 Applikation	480.00 €
			270.00 €
	563 630	GST05L Aluminium-Stativ	150.00 €

	Artikel Nr.	Bezeichnung /Artikel	unverbindliche Preisemplehlung in Eu 22gf. Mik
Katalog Seite 6	727 585	RUNNER20, automatisches Nivellier	199.00
	727 586	RUNNER24, automatisches Nivellier	235.00
	726 833	CTP103 Aluminium Stativ CLR 101 Teleskoplatte 4m	100.00
atalog Seite 7	641 982	NA720 automatisches Nivellier	60.00 370.00
and greater	641 983	NA724 automatisches Nivellier	480.00
	641 984	NA728 automatisches Nivellier	600.00
	641 985	NA730 automatisches Nivellier	690.00
	663 095 727 587	BSTOIL Aluminium Stativ CLR 101 Teleskoplatte 4m	110.00
atalog Seite 8	352 036	NA2 autom. Universal-Nivellier	60.00 1,800.00
and being being b	352 039	NAK2 autom. Universal-Nivellier (400gon)	2,200.00
	352 038	NAK2 autom. Universal-Nivellier (360°)	2,200.00
	356 121	GPM3 Panplattenmikrometer	1,700.00
	199 899 734 514	GOA2 Autokollimationsokular GFZ3 Zenitokular	1,350.00
	346 475	FOK 73 Okular	670.00 220.00
atalog Seite 9	296 632	GST20 Holz Stativ	290.00
	328 422	GST40 Holz Stativ	540.00
	332 200	GST4 Stativstern	170.00
	727 588 731 123	CLR 102 Teleskoplatte 5m CLR 103 Teleskoplatte 4m	70.00
	743 420	CR 103 Teleskoplatte 5m	75.00 80.00
atalog Seite 10	663 131	BTL5D Aluminium-Teleskoplatte	85.00
	663 130	BTL4D Aluminium-Teleskoplatte	85.00
	555 636	GPLE2N Invar-Nivellierlatte	710.00
	555 637	GPLE3N Invar-Nivellierlatte	990.00
	560 172 559 615	GPLE3N Invar-Nivellierlatte GWL92N Industrie-Nivellierlatte	2,300.00
	559 616	GWL92N Industrie-Nivellierlatte	600.00 770.00
atalog Seite 11	197 000	GLUS1 Lattenuntersatz	60.00
	555 638	GSL3 Strebenpaar	1,040.00
	555 639	GLI20N Lattenrichter	15.00
	555 641	GVP469 Behälter	400.00
atalog Seite 13	555 642 738 932	GVP470 Behälter Sprinter 100 Digitales Nivellier	450.00
atalog serie 15	738 933	Sprinter 100 Digitales Nivellier	740.00 940.00
	741 867	Sprinter 200 Digitales Nivellier	1,240.00
	741 868	Sprinter 200M Digitales Nivellier	1,440.00
	741 905	GKL25 Ladegerät	50.00
	741 882	GSS111 Kombi Nivellierlatte 5m	85.00
	741 883 741 885	GSS111-1 Kombi Nivellierlatte Imperial GSS111-2 Kombi Nivellierlatte Japan	9.
	741 884	GSS112-3 Kombi Nivellierlatte UK	re re
	741 886	GSS112-5 Kombi Nivellierlatte Spanisch	L.
Im Katalog nicht aufgeführt	746 613	GSS112 Kombi Nivellierlatte 4m	70.00
	663 095	BST01L Aluminium Stativ	110.00
atalog Seite 16	751 747 731 558	Aufrüstoption für Sprinter 100/200M RUGBY 100	120.00
atolog selle 10	731 559	RUGBY 100 wie 731558 jedoch mit NiMH AkkuPack und Ladegerät	a./ 1,565.00
	733 621	RUGBY 100LR	1,500,600,1 L6
	733 622	RUGBY 100LR wie 731621 jedoch mit NiMH AkkuPack und Ladegerät	1,745.00
	734 159	RUGBY 200	A.6
	734 160	RUGBY 200 wie 731621 jedoch ohne Bodenhalterung aber mit NiMH AkkuPack und Ladegerät	1,750.00
atalog Seite 17	726 746 727 165	NiMH Batterie Set NiMH-Ladegerät	150.00
	733 077	Wand-/Bodenbefestigung für RUGBY[TM] 200	40.00
	732 791	Magnet-Zieltafel für RUGBY[TM] 200	15.00
	731 645	Infratrot Fernbedienung für RUGBY[TM] 200	190.00
atalog Seite 18	741 751	RUGBY 3005G	2,995.00
	741 752	RUGBY 400SG	3,895.00
	739 854 739 870	Fernbedienung für Rugby 400DG Fernrohr und Halterung	495.00
	727 542	Leica 306° CAB Sensor	95.00 1.950.00
atalog Seite 19	748 704	Piper 100	2,995.00
	748 710	Piper 200	3,245.00
	725 920	Zieleinlage klein	19.00
	725 876	Zieleinlage groß	22.00
talog Seite 20	746 157 727 163	Fernbedienung für Piper 100/200	163.00
The server and s	730 463	Rod-Eye PRO Sensor Rod-Eye MINI Sensor	335.00 160.00
	739 575	Rod-Eye Classic Sensor	265.00
	731 439	Netzkabel 2-polig EU	10.00
	723 777	Laserpunkt-Sichtbrille	20.00
	726 766	Tragekoffer für Rugby 100	110.00
	731 831 743 014	Tragekoffer für Rugby 100LR	110.00
	731 832	Tragekoffer Innenausbau für Rugby 200 Tragekoffer Standard für Rugby 200	220.00 110.00
	732 335	Fussbefestigung für Rugby 200	00.011
talog Seite 21	744 365	Tragekoffer für Rugby 300SG	150.00
	744 366	Tragekoffer für Rugby 400DG	150.00
	739 855	Batterien NiMH Paket für Rugby 300SG/400DG	95.00
	741 349	Ladegerät NiMH für Rugby 300SG/400DG	90.00
	385 500	GLS11, Reflektorstab	220.00
	753 492	GPR112, "Basic" Rundprisma	180.00
	663 099 746 155	LAT 195, Laser-Kurbelstativ Tragekoffer für Piper 100	290.00
	746 155	Tragekoffer für Piper 200	150.00 350.00
	746 159	Dreifuss mit Halterungsbügel	50.00
	140 133	Dicituss fillt fiditeruliesbuger	